

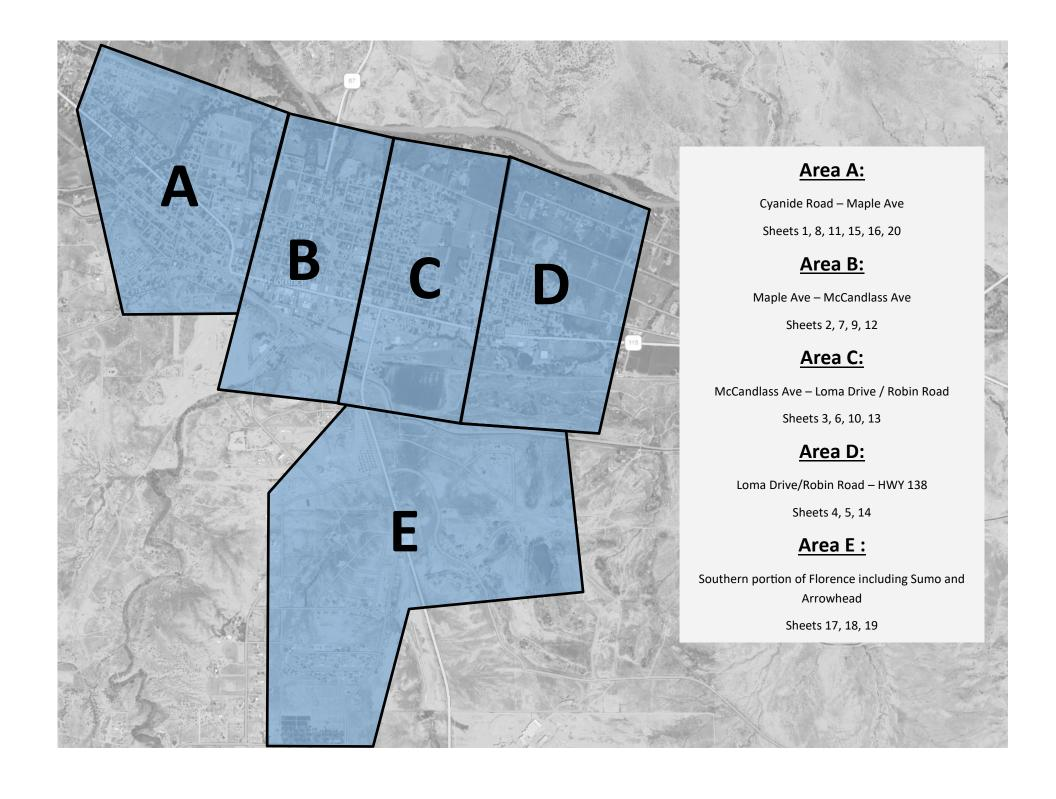
Street Needs Assessment

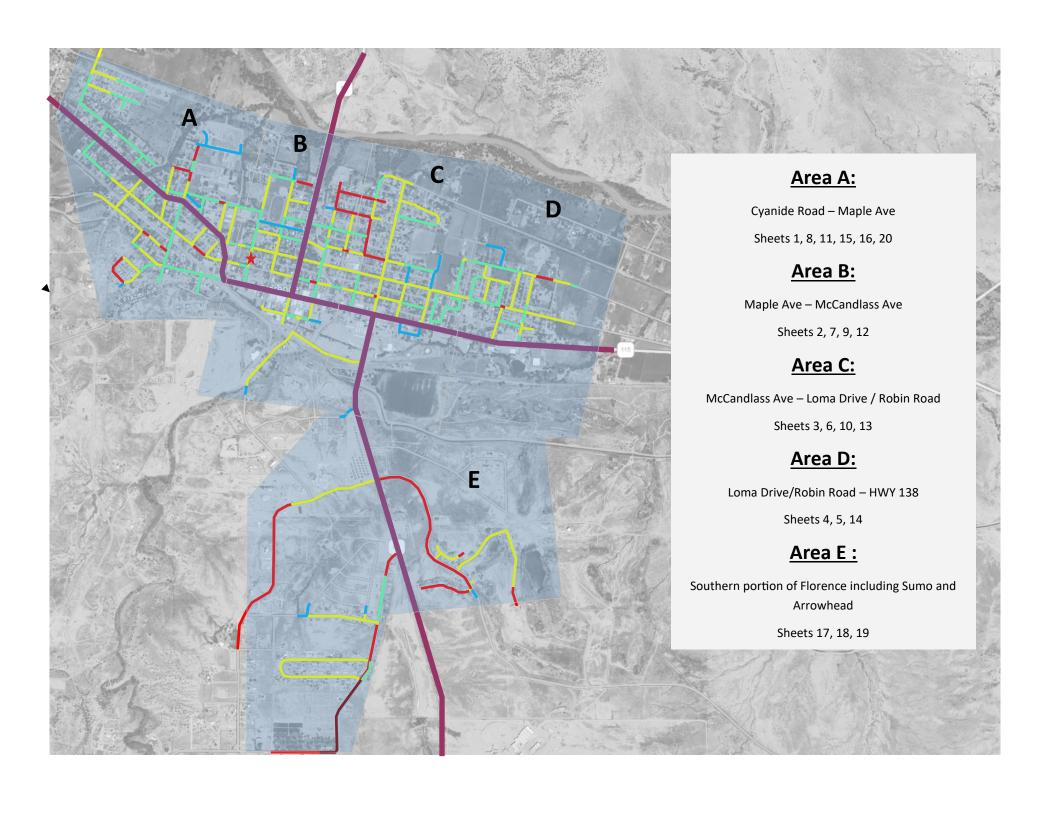
Supplemental Report for Easy Review This packet contains the exact same information as contained in the Street Needs Assessment (less photos and commentary); it is simply designed to be easier to read and review using the following changes:

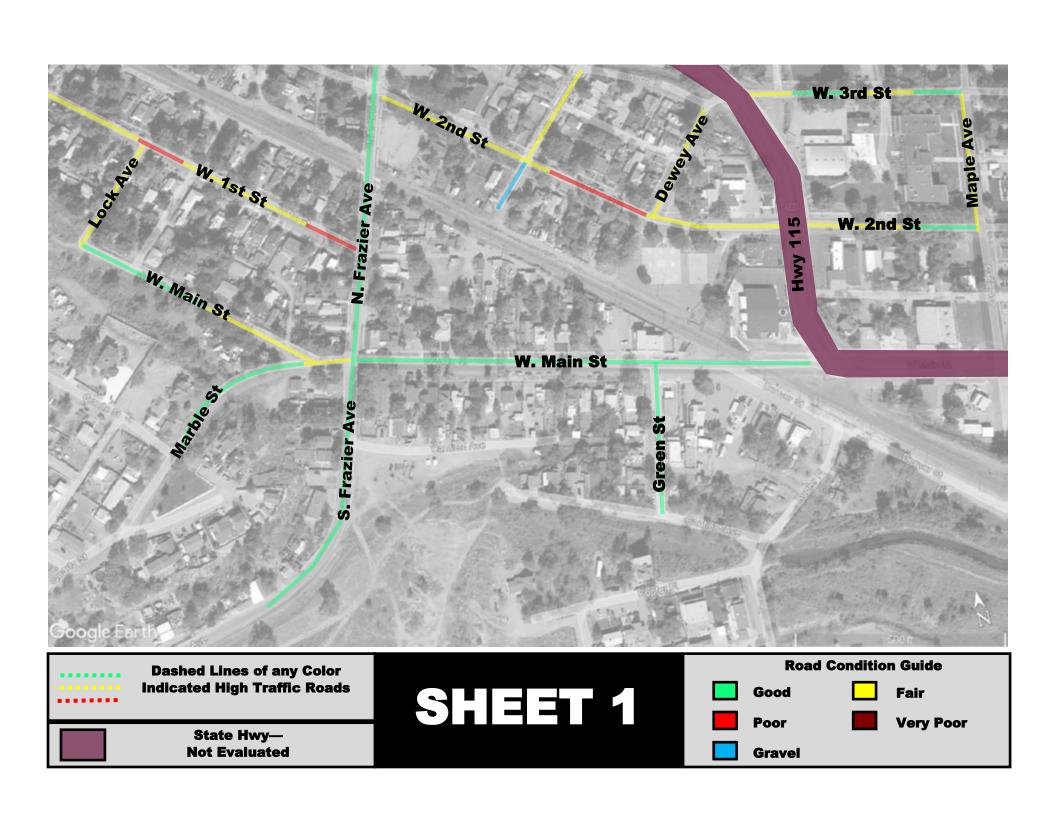
- All aerial photos are identical to those utilized by 3 Rocks; they have simply been recolored to monochromatic and slightly faded in order to reduce the "busyness of the background" so that pertinent information stands out more.
- The condition notations have been removed and replaced by colored lines. The color key is included in each photo. This helps to more easily delineate where each condition begins and ends and makes it easier for the reviewer to differentiate between conditions.
 - Please note, "Fair Poor" and "Fair Good" are all shown as "Fair" on the easy to review version, as the application of the "Fair Poor" and "Fair Good" notations was inconsistent across all aerials.
- Street names have been added and bolded for major streets in order to improve visibility
- Two overall maps have been included. While these maps were not included in the original assessment, they are wholly based off the data in from the aerials in the original assessment:
 - A breakdown of the City by sections (A-E) to help to better identify where an individual street/sheet may be located)
 - Please note, there was considerable overlap between sheets, but the way the overlap occurred was inconsistent. While the original intentional was to outline each sheet on the overall map, this was "busy" to the point of being unreadable. While this solution does require the reviewer to potentially look through multiple pages to find the sheet they are looking for it should still reduce the number of sheets to be reviewed in such a search.
 - The same breakdown with an overlay of all conditions is included to help to better identify larger "pockets" of conditions.

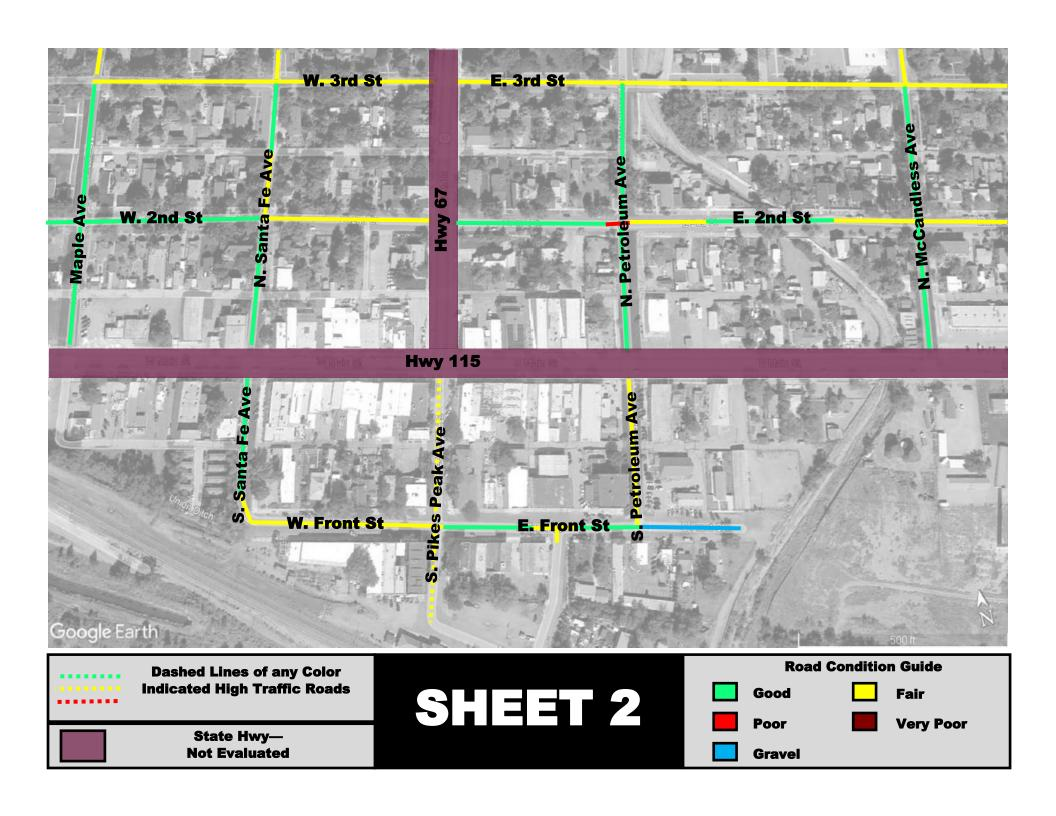
Additionally, an easier-to review version of the condition chart has been included, and sorted by condition.

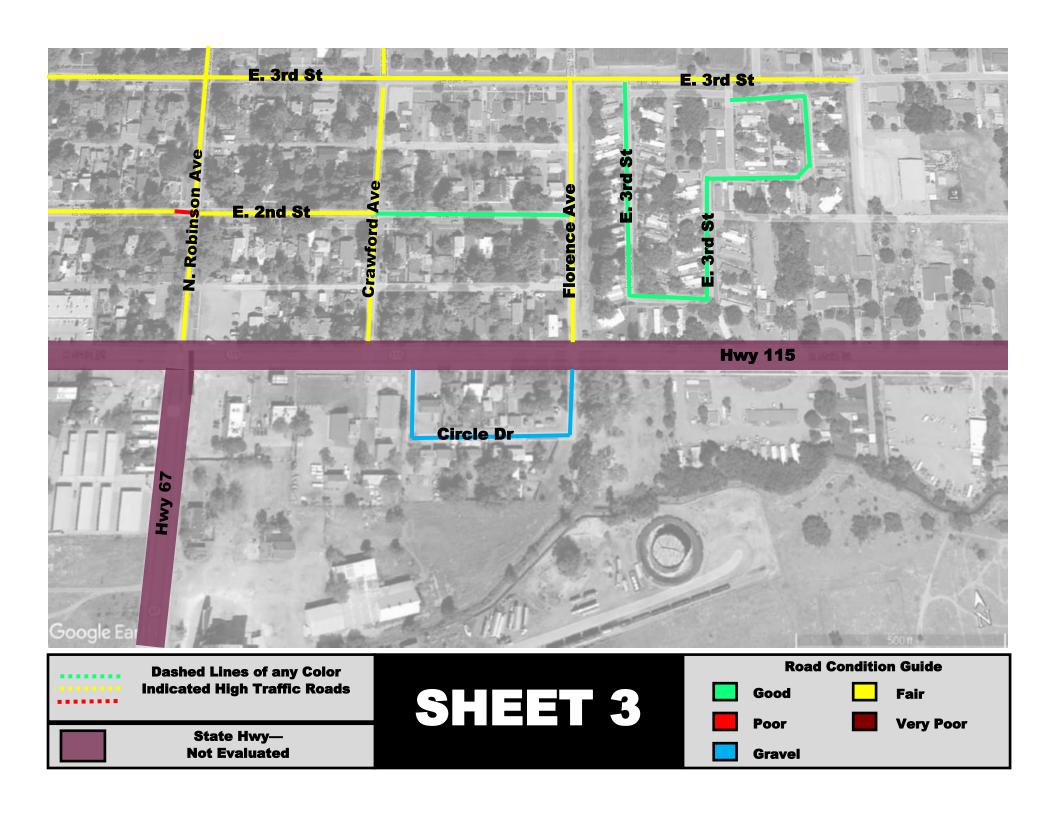
Please note: the two highlighted lines on the "Poor" condition chart are believed to be misclassified based on the condition of the associated roads; this will be requested for clerical correction prior to finalization of he report.

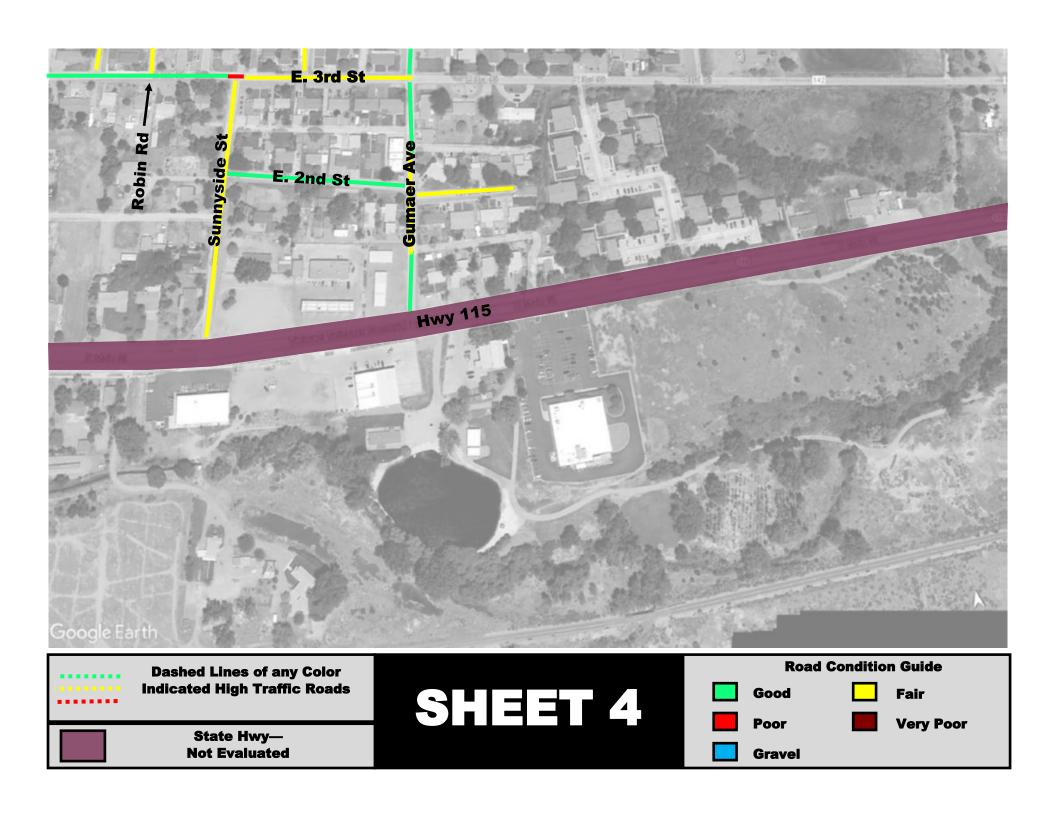


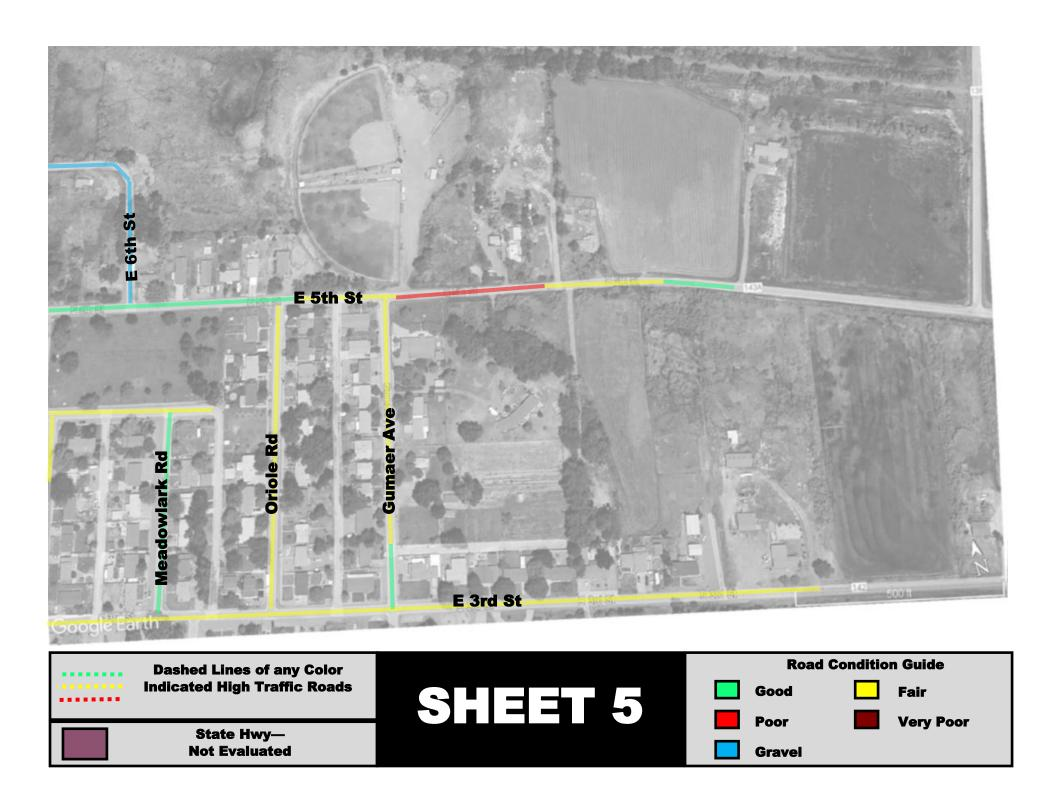


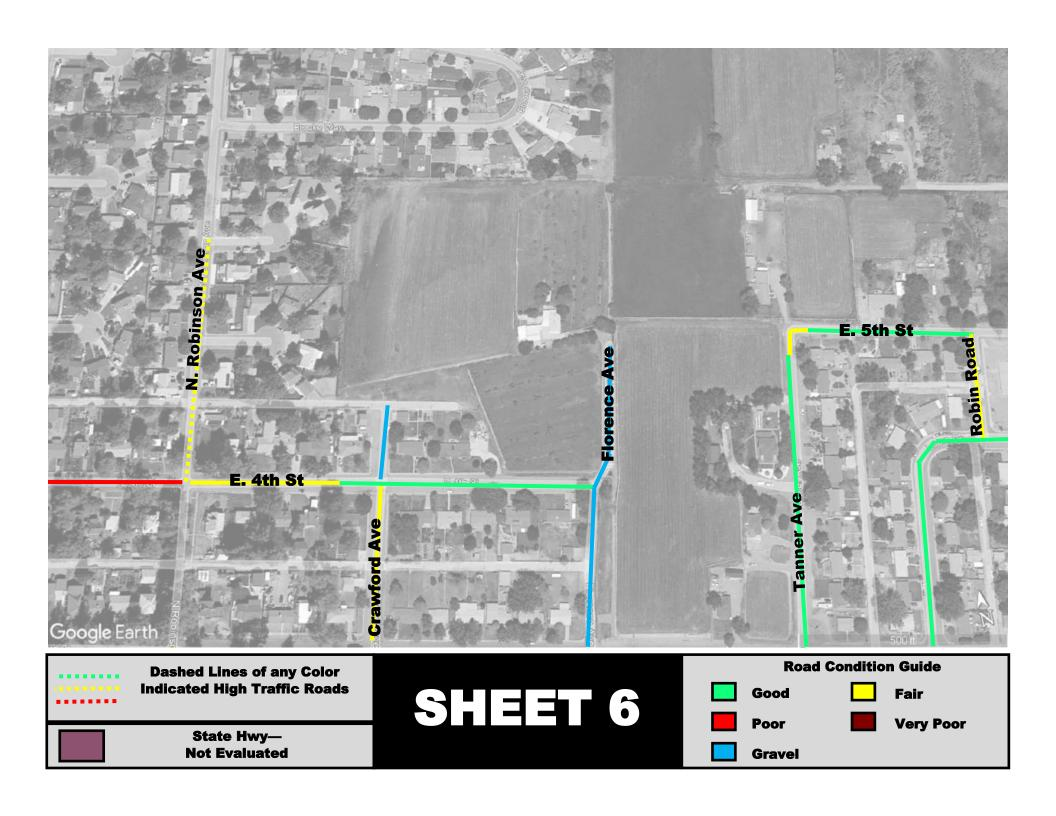


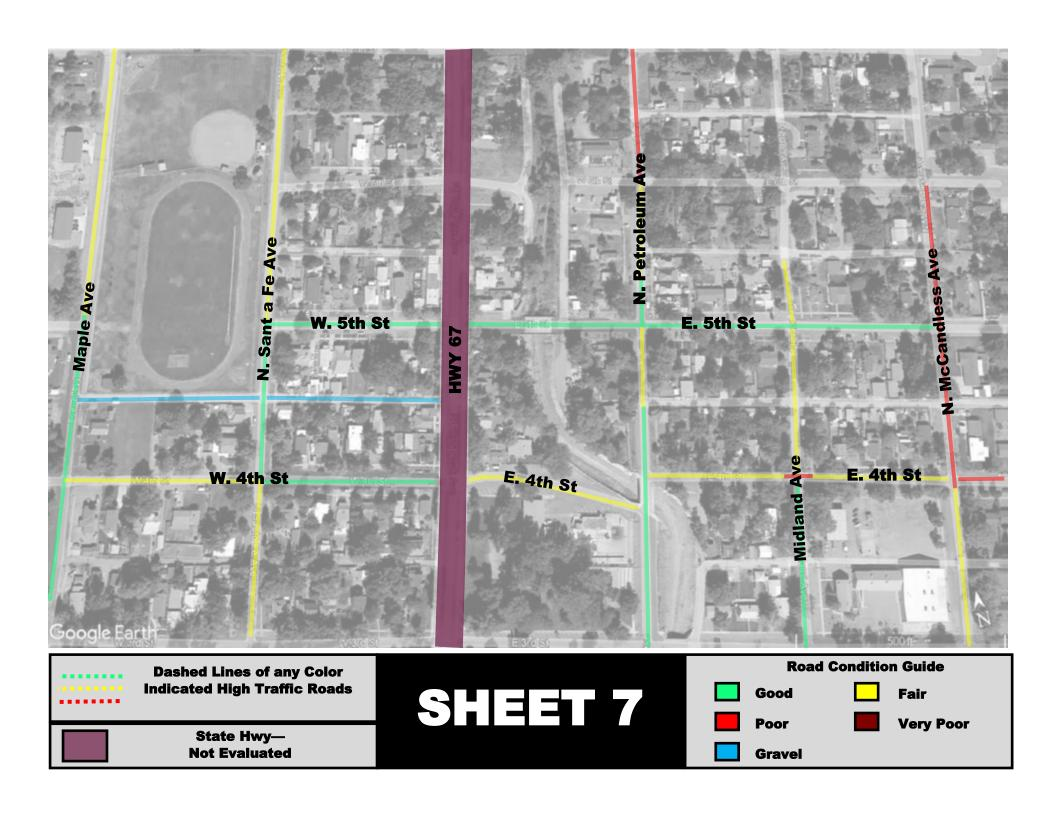


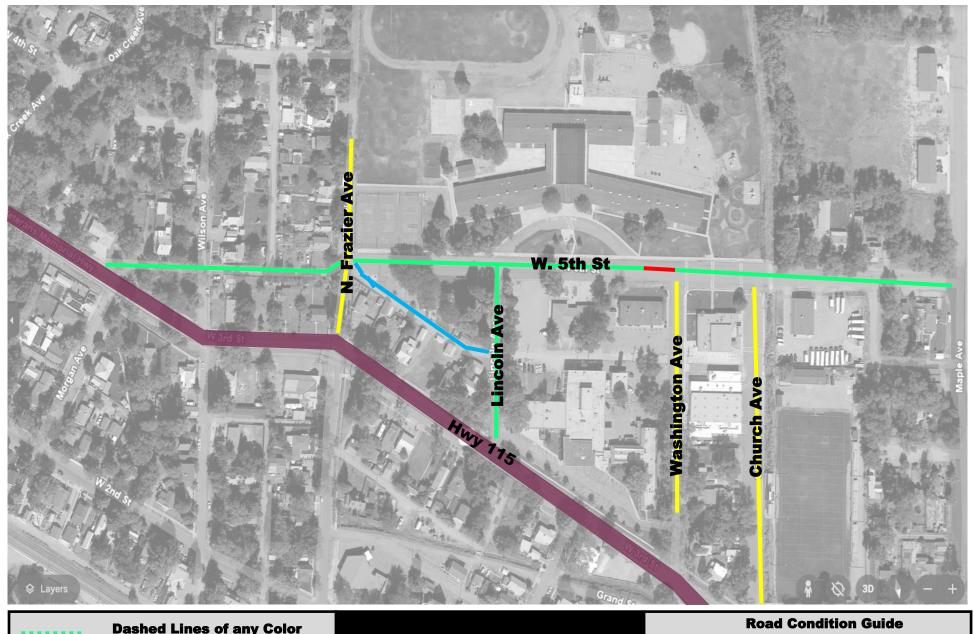














SHEET 8





Fair



Poor



Very Poor



Gravel

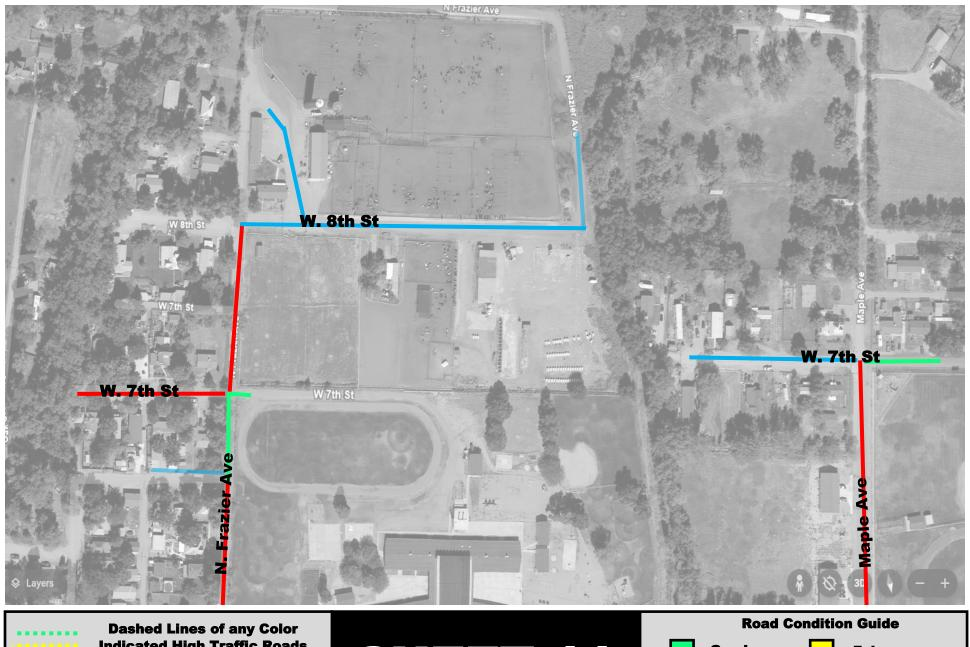






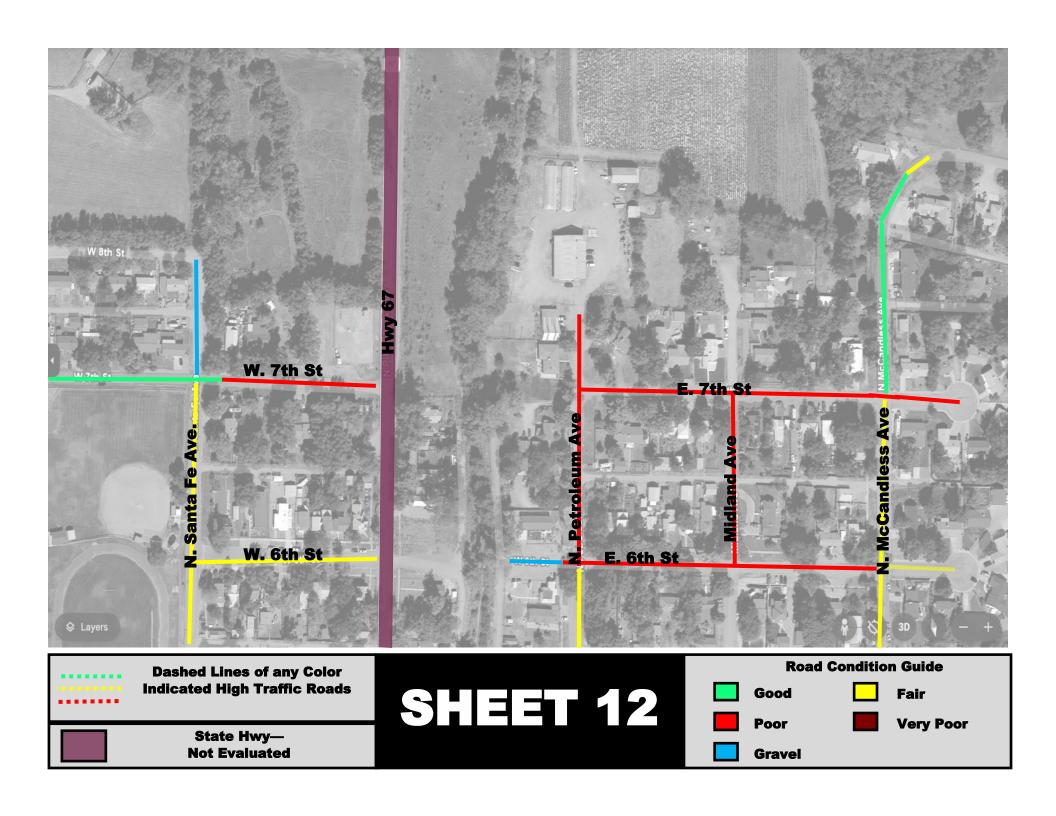
















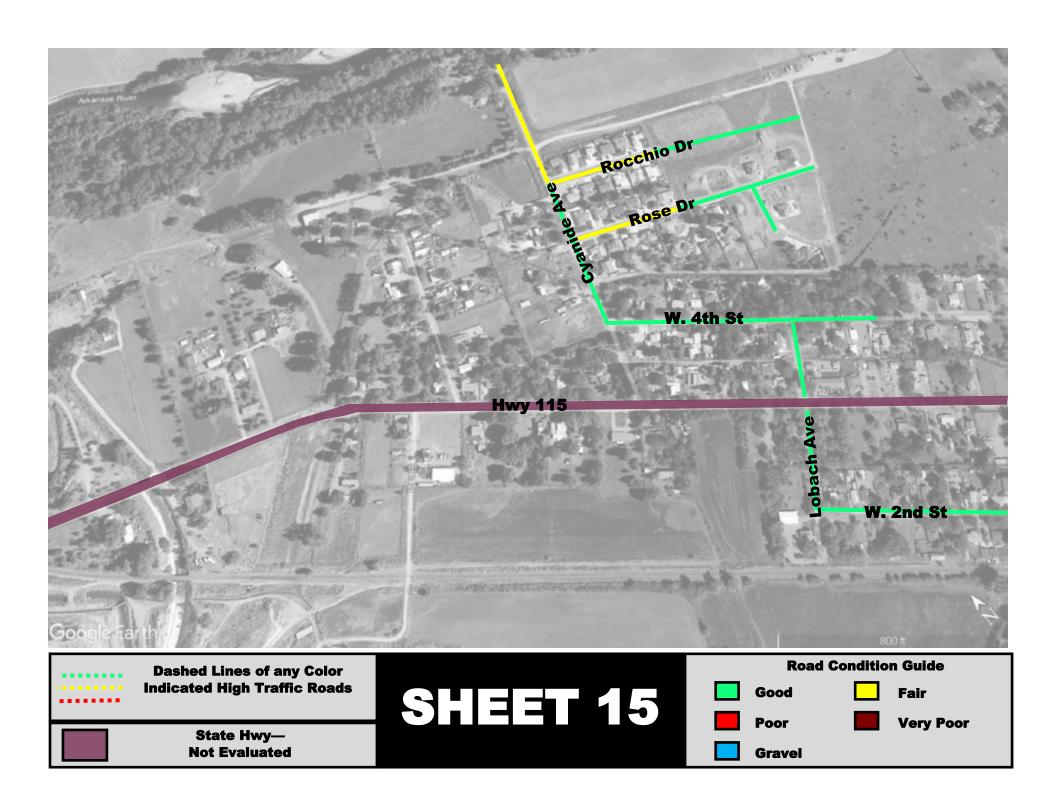


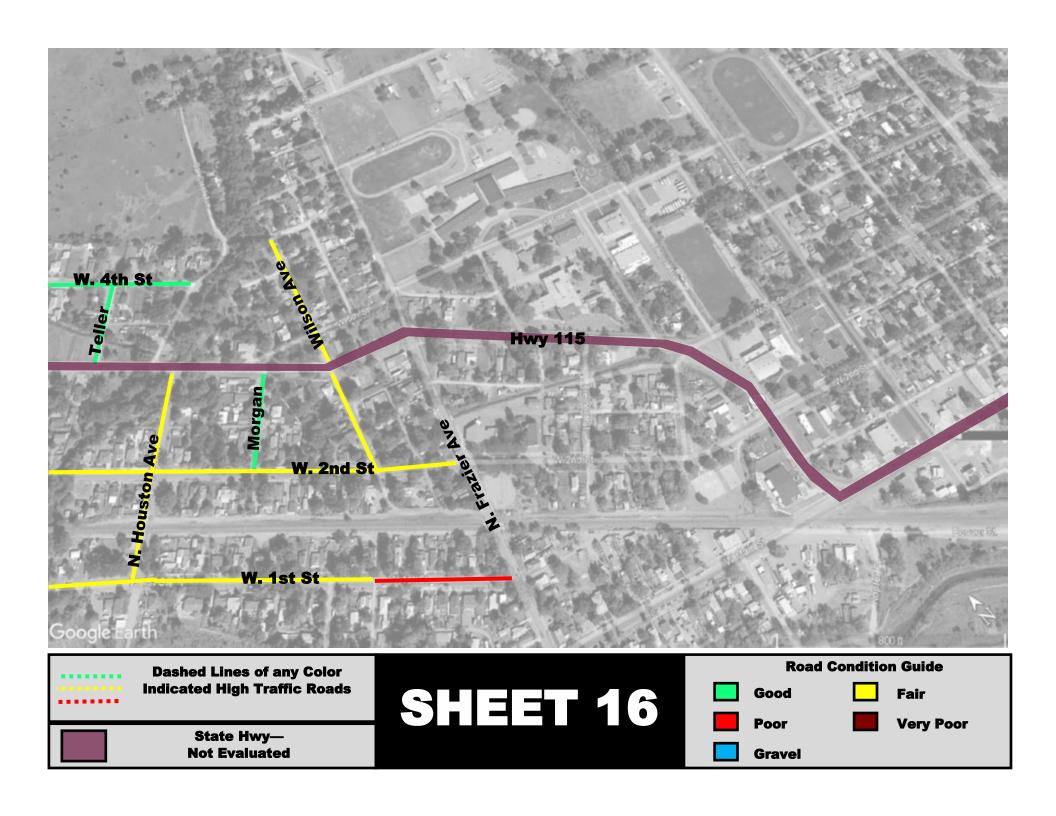


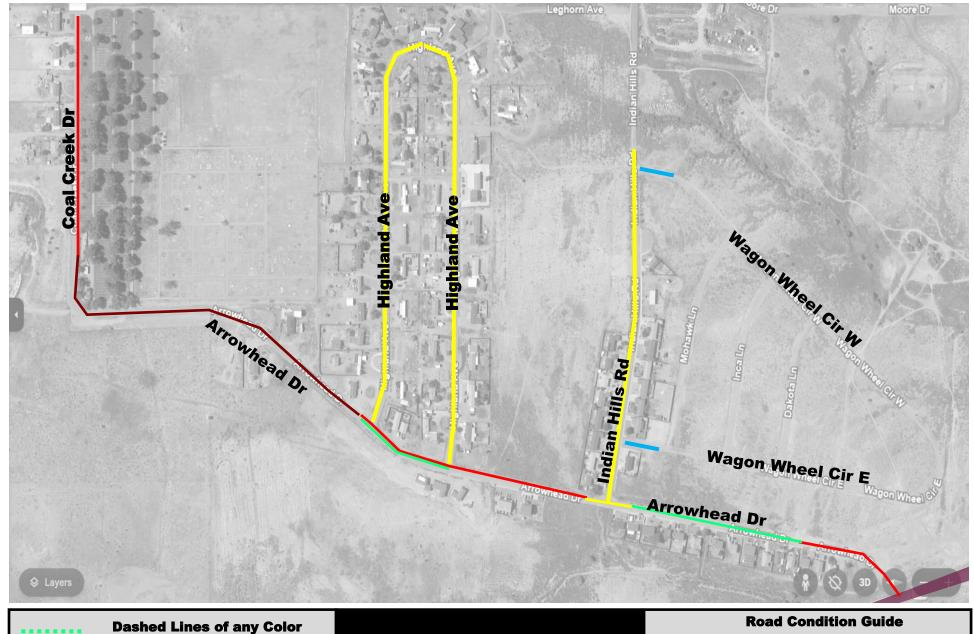


SHEET 14

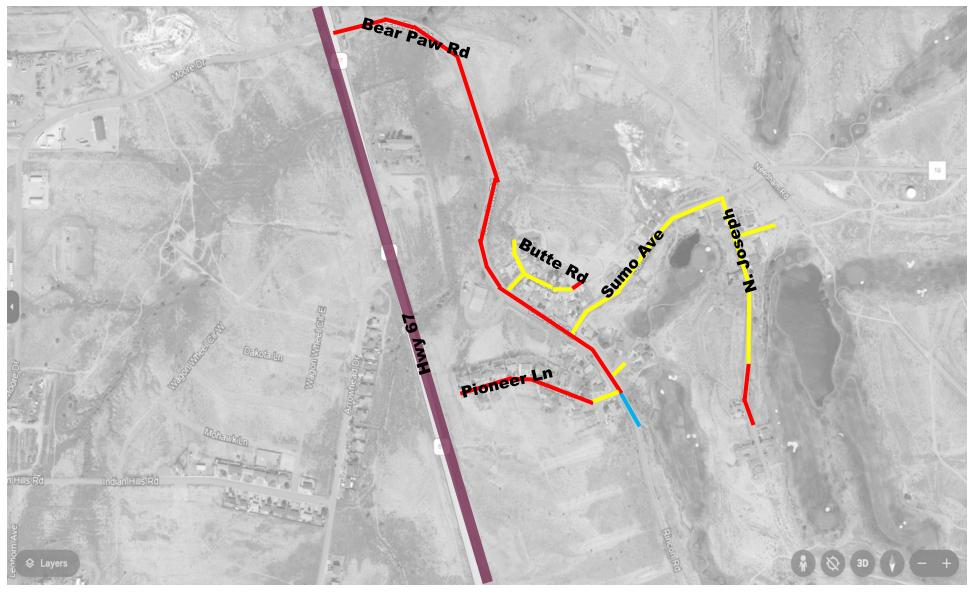
Road Condition Guide Good Fair Poor Very Poor Gravel

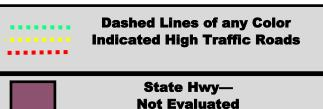




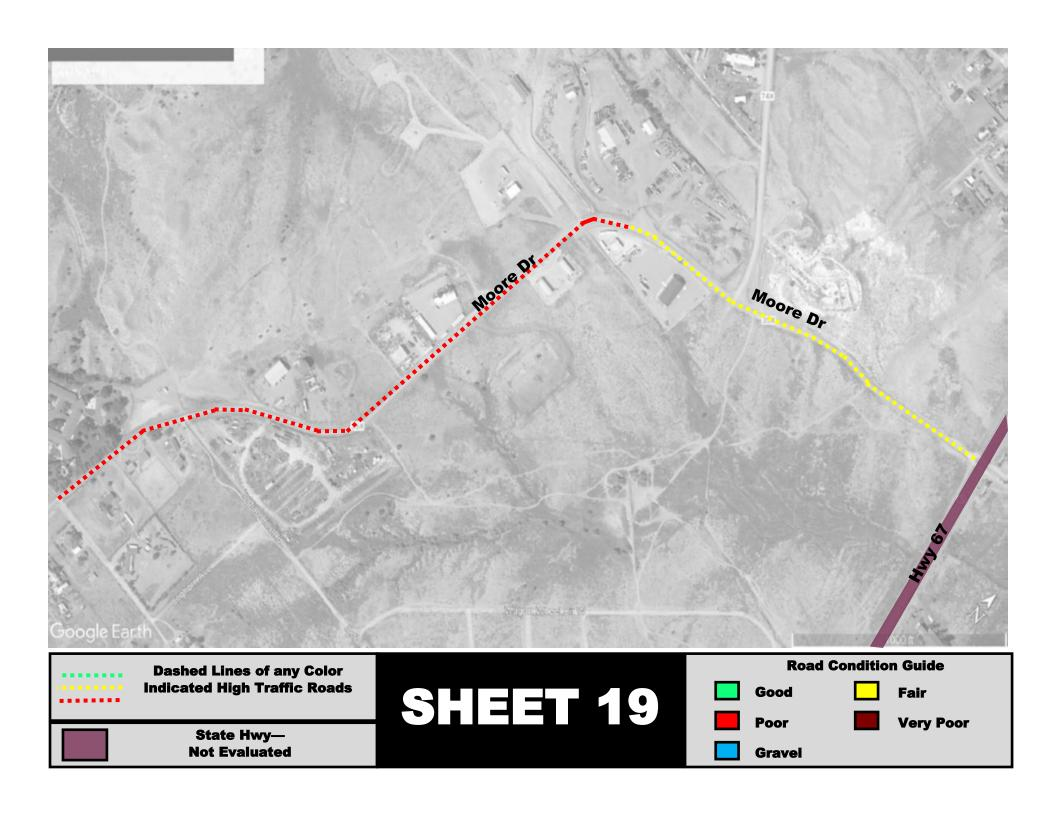


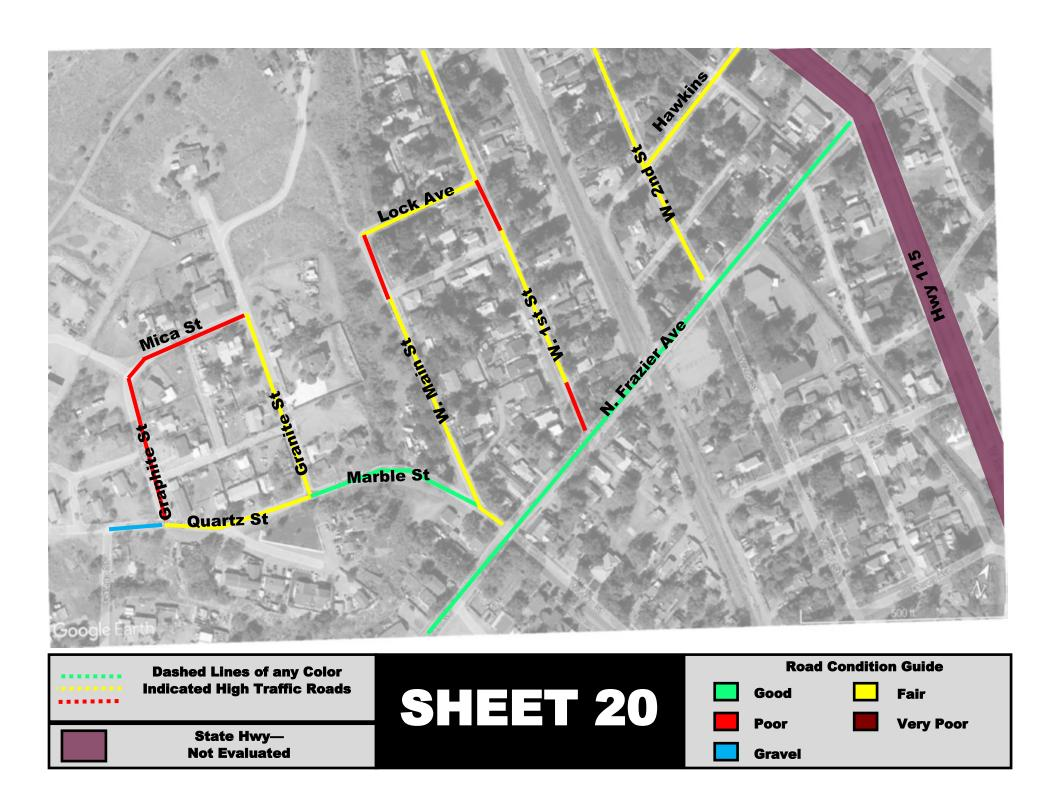












		High	C	ondition	(in Linea	PRIORITY				
Street Name and Description	SHEET	Volume Street?	Good	Fair- Good	Fair- Poor	Poor	Very Poor	HIGH	MEDIUM	LOW
E 5th St-N Santa Fe to Pikes Peak	7,8		433							
E 6th St										
Green St	1		379							
Lincoln Ave	8	Y	384							
Lobach Ave	15		301							
Loma Dr	5, 6		597		537					
Marble St	1		411							
Meadowlark Rd	5		442							
Morgan Ave	16		354							
Oriole Rd	5			710						
S Santa Fe Ave	2		280	40						
Tanner Ave	6		691	50						
Teller Ave	16	_	327		_	_				
W 5th St-Maple to Morgan Ave	8		2,150							
W Main St	1	Υ	1,950							

		High	С	ondition	(in Linea	ar Feet)		PRIORITY		
Street Name and Description	SHEET	Volume Street?	Good	Fair- Good	Fair- Poor	Poor	Very Poor	HIGH	MEDIUM	LOW
Brooke Way	13		724	990						
Butte Rd	18			649						
Butte Rd (Cul de Sac Gravel)	18					54				
Church Ave	8			673						
Clyde Dr	18			270						
Crawford Ave	3,6		51	1,220						
Cyanide Ave	15		661	669						
Dewey Ave	1			344						
E 2nd St- Gumaer Ave east	4			271						
E 2nd St- Pikes Peak to Florence	2,4	Υ	1,405	1,235		76				
E 2nd St- Sunnyside St east	2,4		503							
E 4th St - Petroleum to Florence	7		494	1,597		252				
E 4th St - Pikes Peak to	7			436						
E 5th St - Pikes Peak to 5th	7		1,200	185		313				
E 5th St - Tanner to City limit	5,6		1,096	808		478				
E 6th St - N Petroleum to Cul-de-	12			180		725				
E 8th St/CR 119	13			338						
E Front St	2		394	76						
Florence Ave - Main St to 3rd St	3	Υ		743						
Fremont St	1			463						
Grand St	20		Gravel							
Granite	20			423						
Gumaer Ave	4,5	Υ	441	866						
Highland Ave	17			3,481						
Indian Hills Rd	17	_		1,313			_	_		
Lock Ave	1			307						
Maple Ave	2,7, 11		1,120	572		491				
Mica St	20			298						
Midland Ave	7, 12		630	449		365				
N Houston Ave	16			750			_			

Street Name and Deceription	CHEET	riigii Valuma	C	ondition (PRIORITY				
Street Name and Description	SHEET	Volume Stroot?	Good	Cood	Page	Poor	Very Door	HIGH	MEDIUM	LOW
N Joseph St	18			1,200		480				
N Petroleum Ave	7, 12		1,415	778		545				
N Robinson Ave	3,6	Υ		2,682						
N Santa Fe Ave	7, 12		803	402						
Pioneer Ln	18			735		319				
Railroad St	9			1,803						
Robin Rd - 3rd to Loma	4,5			441						
Robin Rd - Loma to 5th	6			236						
Rocchio Drive	15		568	500						
Rose Ave	15		519	791						
S Petroleum Ave	2			338						
Sumo Ave	18			1,281						
W 2nd St	1, 2,15		1,978	2,041	380	591				
W 4th St - Cyandide to Oak Creek	6,7,15		1,998							
W 4th St - Maple to Pikes Peak	6,7,15		480	452						
W 6th St	12			419						
Washington Ave	8	Υ		634						
Wilson Ave	16			593						

		High	С	ondition ((in Linea		PRIORITY			
Street Name and Description	SHEET	Volume Street?	Good	Fair- Good	Fair- Poor	Poor	Very Poor	HIGH	MEDIUM	LOW
Arrrowhead Drive	17	Y	1,460	72		2,936	1,613			
Bear Paw Rd	18					3,269				
E 7th St	12					991				
E 3rd St	2, 3,4,5	Y	959	4,641	61					
E 3rd St - Alpine Village MHP	3		1,976							
Graphite St	20					335				
Moore Drive	19	Υ		1,883		4,208				
N Frazier Ave	1,8,11	Y	1,700			640				
N McCandless Ave	2, 7, 12	Υ	681		1,275	681				
S Pikes Peak	2	Υ			328					
Sunnyside St	4			599						
W 1st St	1,16				1,063	463				
W 3rd St	1,2	Y Y	259	1,268						
W 7th St - Maple to N Pikes Peak	11, 12		500			360				
W 7th St - W of N Frazier	11					340				
W Front St	2	Υ			454					

	·	High	С	ondition	(in Linea	PRIORITY				
Street Name and Description		Volume Street?	Good	Fair- Good	Fair- Poor	Poor	Very Poor	HIGH	MEDIUM	LOW
Circle Drive	3			G	ravel					
E 6th St	5			G	ravel					
Hawkins Ave	16			418						
S Frazier Ave	1	Y	1,080							

		High	(Condition	(in Linea	ar Feet)		PRIORITY			
Street Name and Description	SHEET	Volume	Good	Fair-	Fair-	Poor	Very	HIGH	MEDIUM	LOW	
		Street?	0000	Good	Poor		Poor	111011	WIEDIOW	LOW	
W 1st St	1,16				1,063	463					
W 2nd St	1, 2,15		1,978	2,041	380	591					
E 2nd St- Pikes Peak to Florence	2,4	Υ	1,405	1,235		76					
E 2nd St- Sunnyside St east	2,4		503								
E 2nd St- Gumaer Ave east	4			271							
W 3rd St	1,2	Υ	259	1,268							
E 3rd St	2, 3,4,5	Υ	959	4,641	61						
E 3rd St - Alpine Village MHP	3		1,976								
W Main St	1	Υ	1,950								
E 4th St - Pikes Peak to	7			436							
Petroleum	•			730							
E 4th St - Petroleum to Florence	7		494	1,597		252					
W 4th St - Cyandide to Oak Creek	15, 16		1,998								
W 4th St - Maple to Pikes Peak	7		480	452							
E 5th St - Pikes Peak to 5th	7		1,200	185							
Terrace											
E 5th St - Tanner to City limit	5,6		1,096	808		478					
E 5th St-N Santa Fe to Pikes	7,8		433								
W 5th St-Maple to Morgan Ave	8		2,150								
E 6th St - N Petroleum to Cul-de-	12			180		725					
E 6th St	5			G	ravel	•					
W 6th St	12			419							
E 7th St	12					991					
W 7th St - Maple to N Pikes Peak	11, 12		500			360					
W 7th St - W of N Frazier	11					340					
E 8th St/CR 119	13			338							
Maple Ave	2, 7, 11		1,120	572		491					
Green St	1		379								
N Santa Fe Ave	7, 12		803	402							
S Santa Fe Ave	2		280	40							
S Pikes Peak	2	Υ			328						
N Petroleum Ave	7, 12		1,415	778		545					
S Petroleum Ave	2			338							
Midland Ave	7, 12		630	449		365					
N McCandless Ave	2, 7, 12	Υ	681		1,275	681					
N Robinson Ave	3,6	Υ		2,682							
Crawford Ave	3,6		51	1,220							
Florence Ave - Main St to 3rd St	3	Υ		743							
Sunnyside St	4			599							
Gumaer Ave	4,5	Υ	441	866							
Circle Drive	3			G	ravel						

Cturet Name and Decemention	CUEET	High	Condition (in Linear Feet)					PRIORITY		
Street Name and Description	SHEET	Volume	Good	raii-	raii-	Poor	Very	HIGH	MEDIUM	LOW
Tanner Ave	6		691	50						
Loma Dr	5, 6		597		537					
Robin Rd - 3rd to Loma	4,5			441						
Robin Rd - Loma to 5th	6			236						
Meadowlark Rd	5		442							
Oriole Rd	5			710						
Lincoln Ave	8	Υ	384							
Washington Ave	8	Υ		634						
Church Ave	8			673						
Railroad St	9			1,803	45.4					
W Front St	2	Υ	004	70	454					
E Front St	2		394	76						
Rose Ave	15		519	791						
Rocchio Drive	15 13		568 724	500 990						
Brooke Way				669						
Cyanide Ave	15 15		661 301	669						
Lobach Ave	16		301							
Teller Ave Wilson Ave	16		321	593						
	16			750						
N Houston Ave	16		354	750						
Morgan Ave Hawkins Ave	16		334	418					-	
		Υ	1 700	410		040				
N Frazier Ave S Frazier Ave	1,8,11	Y	1,700 1,080			640				
Fremont St	1	T	1,000	463						
Dewey Ave	1			344						
Grand St	20				Fravel					
Lock Ave	1			307	navei					
Marble St	1		411	301						
Granite	20		711	423						
Graphite St	20			720		335				
Mica St	20			298		000				
Bear Paw Rd	18			200		3,269				
Butte Rd	18			649		5,200				
Butte Rd (Cul de Sac Gravel)	18			0.0		54				
Sumo Ave	18			1,281		,				
N Joseph St	18			1,200		480				
Pioneer Ln	18			735		319				
Clyde Dr	18			270						
Arrrowhead Drive	17	Υ	1,460	72		2,936	1,613			
Highland Ave	17			3,481						
Indian Hills Rd	17			1,313						
Moore Drive	19	Y Y		1,883		4,208				
GRAND TOTAL (feet)	N/A	14	33,795	44,612	4,098	18,599	1,613,	16	48	14